LARIMER COUNTY | DEPARTMENT OF NATURAL RESOURCES

1800 South County Road 31, Loveland, Colorado 80537, 970.619.4570, Larimer.org

LARIMER COUNTY OPEN LANDS ADVISORY BOARD

The mission of Larimer County Department of Natural Resources is to establish, protect and manage significant regional parks and open lands providing quality outdoor recreational opportunities and stewardship of natural resource values. We are committed to fostering a sense of community and appreciation for the natural and agricultural heritage of Larimer County for present and future generations.

Date: July 23, 2020

Time: 5:00 – 8:00 p.m.

Location: Zoom Webinar. Public registration:

https://zoom.us/webinar/register/WN ArV1AUItSVqFU8n9by89Cw

Contact: Please contact Sidney at smichl@larimer.org or 970-619-4462 if you are unable to attend

AGENDA

Scheduled times are subject to change.

- CALL TO ORDER/INTRODUCTIONS
- 2. PUBLIC COMMENT
- 3. AGENDA REVIEW
- 4. REVIEW AND APPROVAL OF LAST MEETING MINUTES
- 5. INFORMATION & ANNOUNCEMENTS
 - a. Natural Resources events for this month: <u>larimer.org/naturalresources</u>.
 - To sign up for Open Lands Advisory Board updates, go to <u>apps.larimer.org/subscriptions.cfm</u>, enter your email, click "Subscribe," and check the "Open Lands Advisory Board" box.
 - c. Kyger Trail connection complete from Windsor to River Bluffs Open Space and Poudre Trail. Zac Wiebe
 - d. The Small Grants for Community Partnering Program is accepting applications for the 2021 grant cycle now through 5:00 p.m. on September 11, 2020. A grant webinar will be available to interested applicants on August 5th and will cover how the program works, any changes and updates, application tips, etc. Zac

- 6. UPDATES & REPORTS
 - a. 2019 Annual Report Daylan
 - b. Electric motorized bike study update Zac and Chris
- 7. DISCUSSION ITEMS
- 8. ACTION ITEMS
 - a. Board Election of Officers
- 9. OTHER BUSINESS
- 10. NEXT MEETING SCHEDULED: August 27, 2020 via Zoom Webinar
- 11. EXECUTIVE SESSION: Pursuant to C.R.S. (24-6-402(4)(a)) for discussion pertaining to the purchase, acquisition, lease, transfer or sale of any real, personal or other property interest.
- 12. ADJOURN

Included in PDF:	Attached Separately:
Agenda	Minutes of last meeting
 Sales Tax Revenue Distribution Report 	News articles
2019 Annual Report	



OPEN SPACE SALES TAX ACTIVITY May 2020 Distribution

D	$\Gamma \chi$	717	NT	ТΠ	ES	
ĸ	г. \	/ F	.IN	u		

SALES TAX	\$ 1,242,664.68
MV USE TAX	\$ 62,852.39
BUILDING USE TAX	\$ 182,714.88
INTEREST	\$ 1,091.00
TOTAL REVENUE	\$ 1 489 322 95

EXPENDITURES:

PERSONNEL & OPERATING \$ 6,768.07 \$ 22,280.36 \$ 22,280.36

NET REVENUE: \$ 1,482,554.88

% SALES TAX DISTRIBUTED TO INCORP. AREAS (USED AS A BASIS)

50%

<u>DISTRIBUTION BASED ON POPULATION</u>
2019 State of Colorado Statistics

	2018	% OF INCORP			
	POPULATION	AREA	REVENUE		
				_	
FORT COLLINS	167,347	59.36	\$	439,998.57	
LOVELAND	77,226	27.39	\$	203,047.14	
ESTES PARK	6,301	2.23	\$	16,566.96	
BERTHOUD	7,632	2.71	\$	20,066.50	
WELLINGTON	9,894	3.51	\$	26,013.89	
WINDSOR	7,329	2.60	\$	19,269.84	
JOHNSTOWN	2,235	0.79	\$	5,876.39	
TIMNATH	3,970	1.41	\$	10,438.16	
TOTAL INCORP.	281,934	100.00	\$	741,277.44	

DISTRIBUTION BASED ON SALES TAX GENERATION

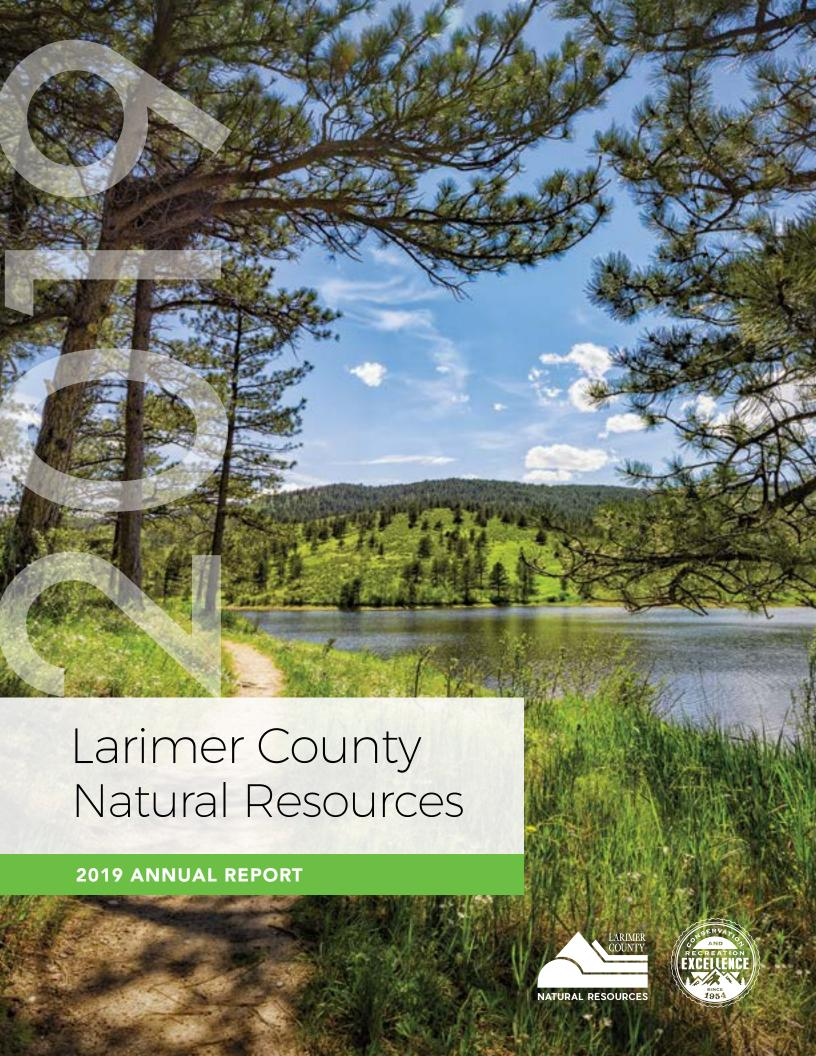
2019 Larimer County Statistics

	2018		% OF INCORP		
	GI	ENERATION	AREA SALES TAX	<u>REVENUE</u>	
FORT COLLINS	\$	13,743,866	53.93	\$	399,803.78
LOVELAND	\$	7,720,582	30.29	\$	224,547.13
ESTES PARK	\$	1,539,645	6.04	\$	44,779.38
BERTHOUD	\$	263,974	1.04	\$	7,677.47
WELLINGTON	\$	232,991	0.91	\$	6,776.37
WINDSOR	\$	298,484	1.17	\$	8,681.19
JOHNSTOWN	\$	851,021	3.34	\$	24,751.28
TIMNATH	\$	836,707	3.28	\$	24,334.98
TOTAL INCORP	\$	25,487,271	100.00	\$	741,351.57

DISTRIBUTION BASED ON HIGHEST YIELD TO INCORPORATED AREAS:

FORT COLLINS	\$ 439,998.57	53.41
LOVELAND	\$ 224,547.13	27.26
ESTES PARK	\$ 44,779.38	5.44
BERTHOUD	\$ 20,066.50	2.44
WELLINGTON	\$ 26,013.89	3.16
WINDSOR	\$ 19,269.84	2.34
JOHNSTOWN	\$ 24,751.28	3.00
TIMNATH	\$ 24,334.98	2.95
TOTAL INCORP	\$ 823,761.56	100.00

DISTRIBUTION FOR MUNIC	PAL A	AGREEMENT:		<u>Y</u>	EAR TO DATE		PAID TO DATE
EODT COLLING	¢.	205 041 04		¢	1.716.120.62	¢	07.675 445 17
FORT COLLINS	\$	395,941.04		\$	1,716,130.63	\$	86,675,445.17
LOVELAND	\$	202,062.98		\$	875,803.31	\$	40,441,971.36
ESTES PARK	\$	40,295.58		\$	174,653.46	\$	6,725,758.18
BERTHOUD	\$	18,057.22		\$	78,265.58	\$	3,190,366.73
WELLINGTON	\$	23,409.09		\$	101,462.21	\$	3,054,099.55
WINDSOR	\$	17,340.33		\$	75,158.33	\$	1,742,298.88
JOHNSTOWN	\$	22,272.91		\$	96,537.65	\$	1,195,656.19
TIMNATH	\$	21,898.29		\$	94,913.96	\$	1,415,138.97
TOTAL INCORP	\$	741,277.44		\$	3,212,925.13	\$	144,440,735.03
TOTAL UNINCORP	\$	741,277.44		\$	3,212,925.13	\$	106,884,427.80
TOTAL	\$	1,482,554.88		\$	6,425,850.26	\$	251,325,162.83
						1	
	\$	(0.00)					



Thank You Citizen Advisory Boards

Land Stewardship Advisory Board
Laura Booth
Renee Galeano-Popp
Ronald Harris
Ernie Marx
Richard McCulloch
Gordon Nuttall (Vice Chair)
Ed Redente (Chair)

Open Lands Advisory Board
Rick Brent
Jason Brothers
K-Lynn Cameron
Mark DeGregorio
Bob Hewson
Peter Kelly
David Marvin (Vice Chair)
Tom Shoemaker
Linda Stanley
Sherri Valentine
Nancy Wallace (Chair)
Ken Zornes

Parks Advisory Board
Steve Ambrose
Steven Amundson
Russell Fruits (Chair)
Robert Harris
Daniela Lawler
Kathy Maher
Amanda Peters
Michael Robinson
Ruthie Rollins
Deborah Shulman (Vice Chair)

Thank you to Larimer County
Government Officials:
Board of County Commissioners:
John Kefalas, Steve Johnson, Tom Donnelly
County Manager: Linda Hoffmann
Community Planning, Infrastructure and
Resources Director: Laurie Kadrich

Cover photo: Pinewood Reservoir Trail, Photo © Jeanie Sumrall-Ajero

An Invitation to Connect


Our shared successes demonstrated in this 2019 Annual Report would not be possible without the willingness of our regional partners, neighboring cities and towns, and members of the community to work side by side. Much gratitude goes to the efforts of our collective work that has been demonstrated this last year. Our team worked diligently to acquire, restore, and reconstruct critical areas of our landscape as well as to reinvest in our properties to improve visitor experience and access to recreation. I invite you to join us in our mission and connect with us. Your involvement will be vital as we address the needs of our growing community.

Daylan W788

Daylan FiggsDirector, Department of Natural Resources

Our Mission

To establish, protect and manage significant regional parks and open lands providing quality outdoor recreational opportunities and stewardship of natural resource values. We are committed to fostering a sense of community and appreciation for the natural and agricultural heritage of Larimer County for present and future generations.



2019 at a Glance



Starburst

1 Starburst Award by Colorado Lottery for the Long View Trail, a 4.4 mile regional trail connecting Fort Collins and Loveland.



55,000

Acres conserved



MILLION
Visitors at
reservoir parks*

\$247M

total revenue collected and distributed to date from the Help Preserve
Open Spaces tax



52,000 nights

camping under the stars

55% NISITORS

choose hiking as primary activity at Horsetooth Mountain Open Space followed by 21% dog walking and 19% wildlife wiewing.*



volunteers donated 20,405 hours of service, equivalent of 10 full-time employees Open Spaces**

4 Reservoir Parks

*Data compiled during Visitor Use Study, Colorado State University, 2018 **Includes Long View Farm and Big Thompson Parks (Glade, Narrows, Forks, and Sleepy Hollow).

Grant Award



Long Awaited Connections

Great Outdoors Colorado (GOCO) granted \$2 million to construct final sections of Poudre River Trail.

Audit Complete



20 Years of Financial Stewardship

Independent auditors, RubinBrown, issued no errors on financial management of sales tax initiative dollars accounting from 1997-2017.

Improving Visitor Experience

When visitors pay a fee to visit a Larimer County park or open space, the money collected goes to support management and improvements on the properties. In 2019, fee increases allowed the Department to begin delivering improvements at our highly visited parks and open spaces to improve visitor experience.

Highlights included:

- Major reconstruction was completed on the heavily used Horsetooth Rock Trail including rerouting portions, improving drainage, and installing steps on steep sections.
- The education pavilion at Horsetooth Reservoir got a jolt of life by adding electrical service to better support campground programs.
- Horsetooth Reservoir's Rotary Park, a heavily used day use parking lot, was repaired and resurfaced.
- Wildlife interactions are increasing as more visitors discover the outdoors. To mitigate this risk, staff installed wildlife resistant trash containers at Hermit Park, Carter Lake, and Horsetooth Reservoir. Additionally, bear boxes were added at all campgrounds in Hermit Park.
- Over \$9 million dollars of capital improvement projects were solidified in 2019 to begin first phases of work in 2020. These funds will be reinvested into our properties through projects that improve reservoir access, campground amenities, roads and other infrastructure that enhance recreational access, safety and security.









Investing in Nature

Our work in 2019 reflects the Department's dedication to conserving key landscapes, providing safe and enjoyable public access, and stewarding natural resources.

Highlights included:

· The final acquisitions of the Poudre River Trail and securing \$2M in Great Outdoors Colorado funding with City of Fort Collins, and towns of Timnath and Windsor to construct remaining portions.



- Finalizing key land acquisitions including an 800 acre inholding at Red Mountain Open Space, buffers to Forks Park, and the 162-acre Pittington Conservation Easement.
- · Completing restoration of a three-quarter mile stretch of the Poudre River at River Bluffs Open Space. This project restored a previously channelized, non-functioning river by re-connecting it to the floodplain.





River Bluffs Open Space © Herb Saperstone



Stabilized and preserved four historic structures from the Herrington and Soderberg homesteads at Horsetooth Mountain Open Space with non-profit partner, HistoriCorps.

· To address weed management issues with a watershed approach, the Land Stewardship Program expanded to provide services to numerous agencies including U.S. Forest Service, local watershed agencies, and others.

Connecting People to Nature

Special thanks to our volunteers who dedicate time and passion to our goals. Collaborations and volunteer time all leverage public funds. Your collective "lift" equals nearly ten fulltime employees.

Highlights included:



383 volunteers



Trailhead outreach tables

900+ community interactions



Campground programs

reaching 1,000 summer visitors



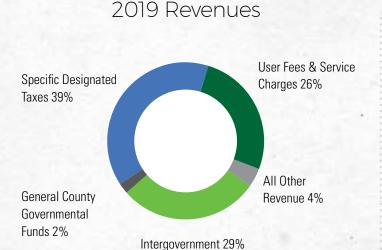
from 18 schools inspiring environmental education



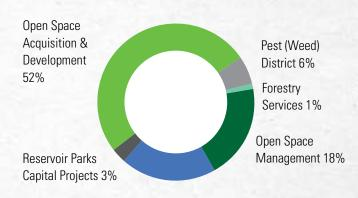
including guided hikes, field trips, outreach, events, and trainings

Financial Summary

Revenues for Larimer County Department of Natural Resources are realized from a number of sources and totaled **\$20.2** million in 2019. Expenses for 2019 were **\$13.2** million.





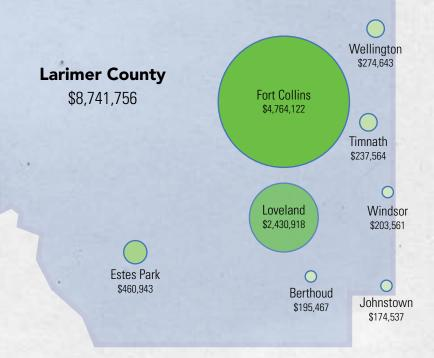


Reservoir Parks Management 20%

Help Preserve Open Spaces Tax Revenues

Revenue from the 1/4-cent Help
Preserve Open Spaces sales and use tax
is shared among Larimer County and eight
municipalities. The tax was extended in 2014
and sunsets in 2043. It is not imposed on food
or prescription drugs. The total revenue collected
to date is more than \$247 million. Distributions
to municipalities are based upon the highest yield
of either population or sales tax generation. This
revenue sharing agreement ensures that residents
throughout Larimer County receive benefits from the
Help Preserve Open Spaces tax.

Total tax revenue collected in 2019 was 17,483,512. This graphic illustrates how the tax was distributed per entity in 2019.



^{*}These figures are not audited. Audit will be completed in mid-2020. Figures in this chart have been rounded where appropriate.